

JTS Topology Suite

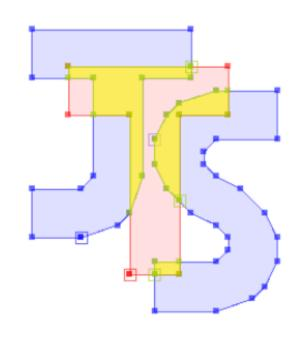
A Library for Geometry Processing

Martin Davis

March 2011

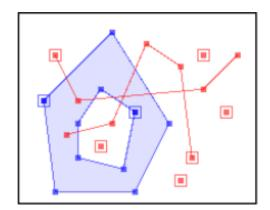
JTS Topology Suite

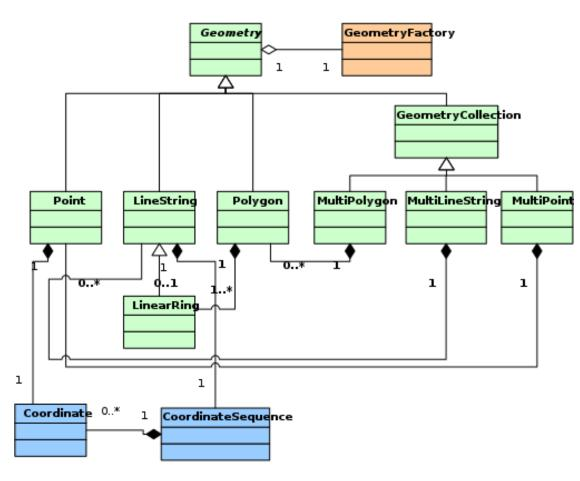
- Core API for processing Geometry
- Full implementation of *OpenGIS Consortium Simple Features for SQL* specification
- 100% Java, Open Source (LGPL)
- 750+ classes, 66K LOC
- Design Features:
 - Fast
 - Robust
 - Complete
- History
 - Version 1.0 released Feb 2002
 - Version 1.11 released March 2010
 - Version 1.12 due Q1 2011



Geometry Model

- Complete model for 2-D linear geometry (OGC SFS model)
 - Point
 - LineString, LinearRing
 - Polygon (with holes)
 - MultiPoint, MultiLineString, MultiPolygon
 - GeometryCollection
- User-defined coordinate representation

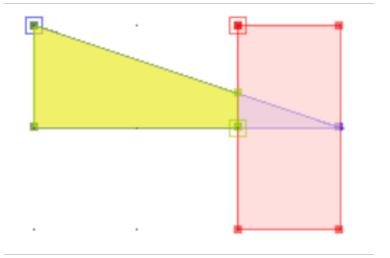




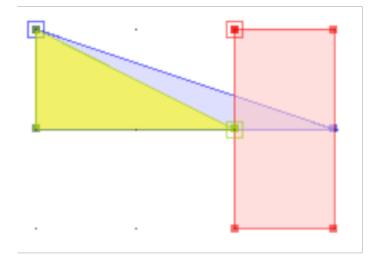
Explicit Precision Model

- Provides ability to specify Precision Model of coordinates
 - Floating Double & Single Precision (IEEE-754)
 - Fixed specified # of decimal places
- Ensures constructive geometry operations are closed over the specified coordinate space





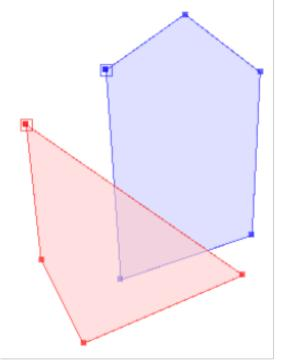
Fixed

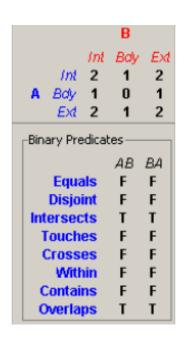


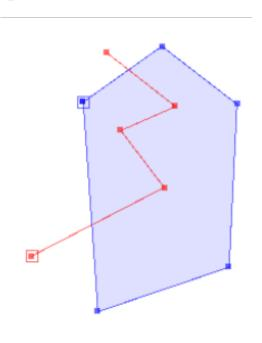
POLYGON ((3 2, 1 2, 1 3, 3 2))

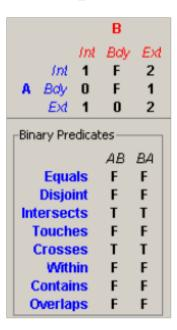
Spatial Predicates

- Computes the spatial relationship of two Geometries
- Implements the Dimensionally Extended 9-Intersection Model (DE-9IM)
 - Computes dimension of intersection of Interior, Boundary, Exterior
- General function
 - o relate(IMpattern)
- Named predicates
 - o intersects, contains, within, equals, disjoint, touches, crosses, overlaps, covers, coveredBy



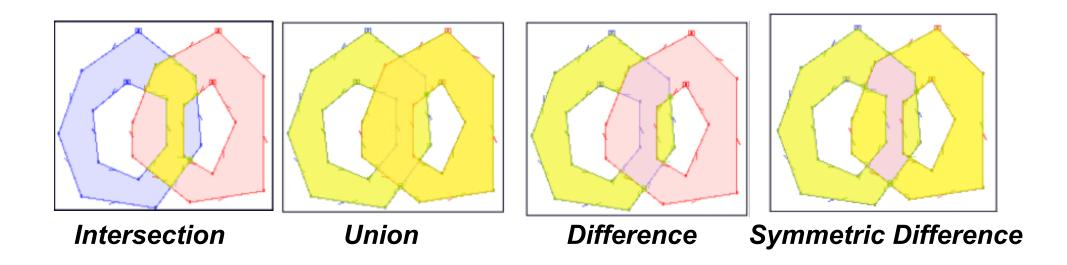




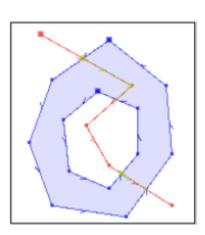


Overlay Methods

• AKA Boolean functions, Set-theoretic functions



• Heterogeneous – all geometry types supported

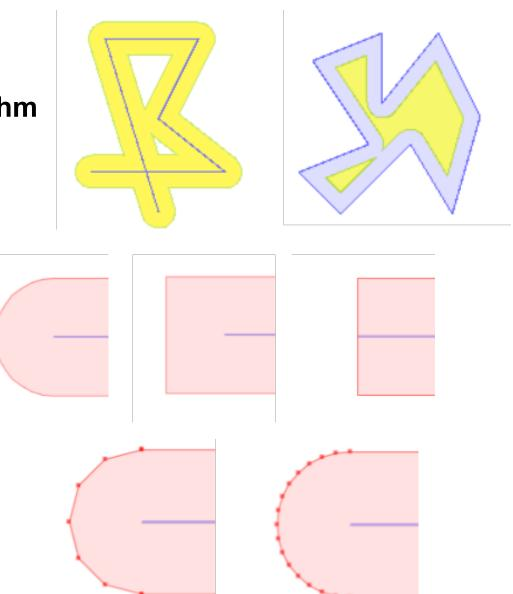


Buffering

- Positive & Negative buffers
 - All Geometry types
 - Robust, efficient algorithm



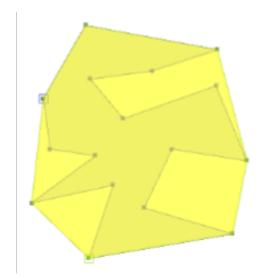
- Round, Square, Butt
- Curve Densification is user controllable



Other Constructive Methods

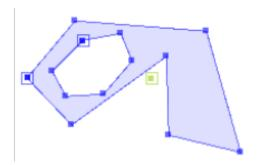
Convex Hull

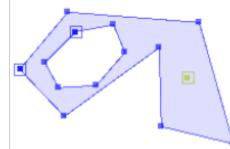
Standard Computational Geometry algorithm

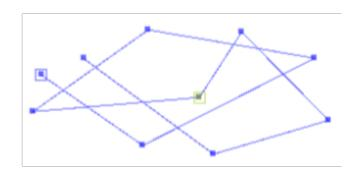


Centroid & InteriorPoint

- Centroid is center of mass (not necessarily in interior)
- Interior point always in interior, as close to centre as possible
- all Geometry types supported







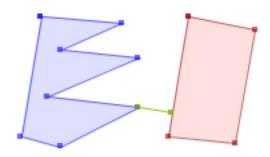
Metric Methods

Area, Length

Length = Perimeter, for Area geometries

Distance

 Constructive – computes location of points providing minimum distance

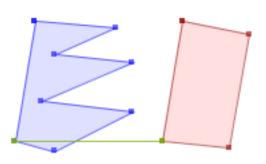


WithinDistance

 "Limited predicate" allows optimized computation

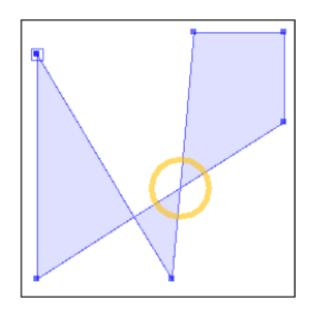
Hausdorff Distance

"How far apart"

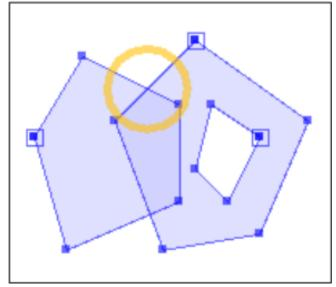


Geometry Validation

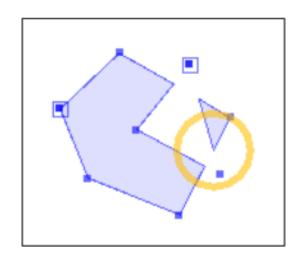
- Validation of Geometry topology essential to ensure correct spatial processing
 - Polygons in particular many possible invalid situations
- JTS provides full Validation of Topology
 - o **isValid** provides simple good/bad test
 - ValidOp class provides detailed error information, including location



Self-intersection



Overlapping Rings

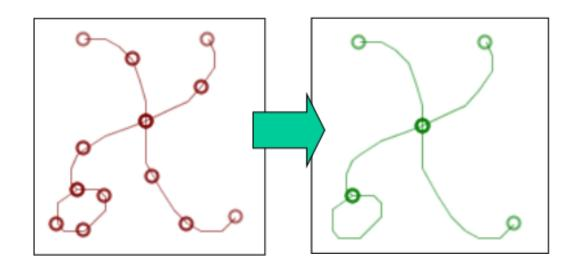


Hole intersects shell

Line Merging, Polygonization

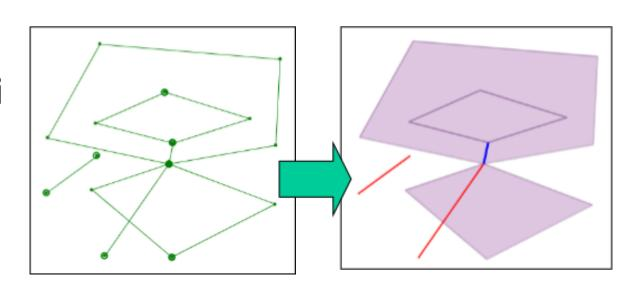
• Line Merging

Removes 2nodes from set of LineStrings



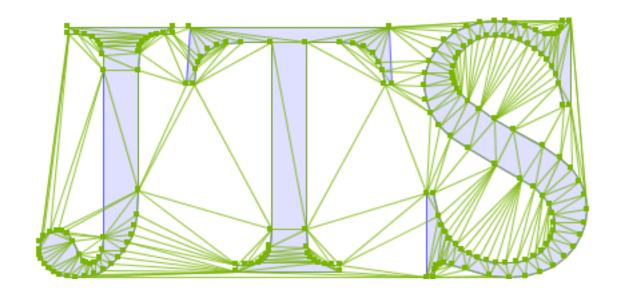
Polygonization

Finds errors(Dangles, Cutlines)

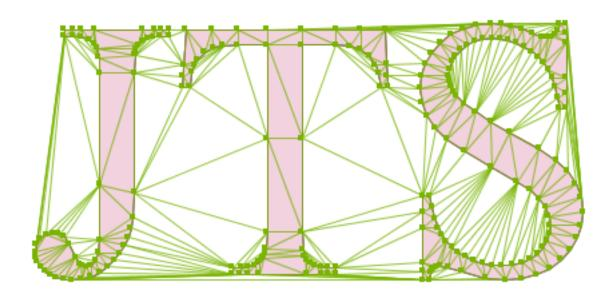


Delaunay Triangulation

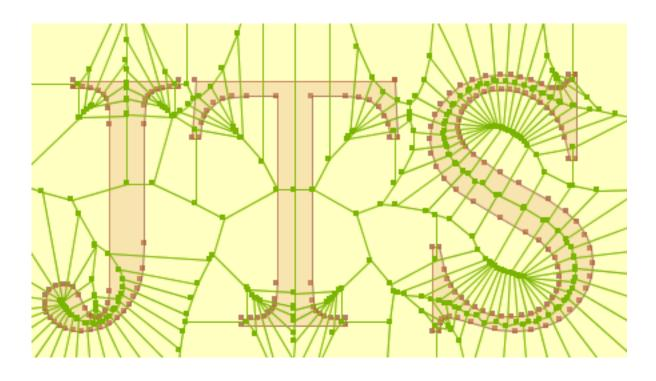
DelaunayTriangulation



Conforming Delaunay Triangulation



Voronoi Diagram



• AKA Thiessen Polygons

Spatial Algorithms & Structures

Numerous fundamental CG algorithms

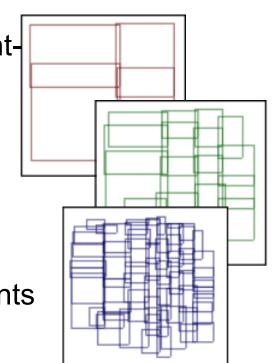
 Line segment intersection, Ring orientation, Point-Line orientation, Point-line distance, etc.

Spatial Indexes

 Quadtree, STRtree, kD-tree, Bintree, MonotoneChains, SweepLine

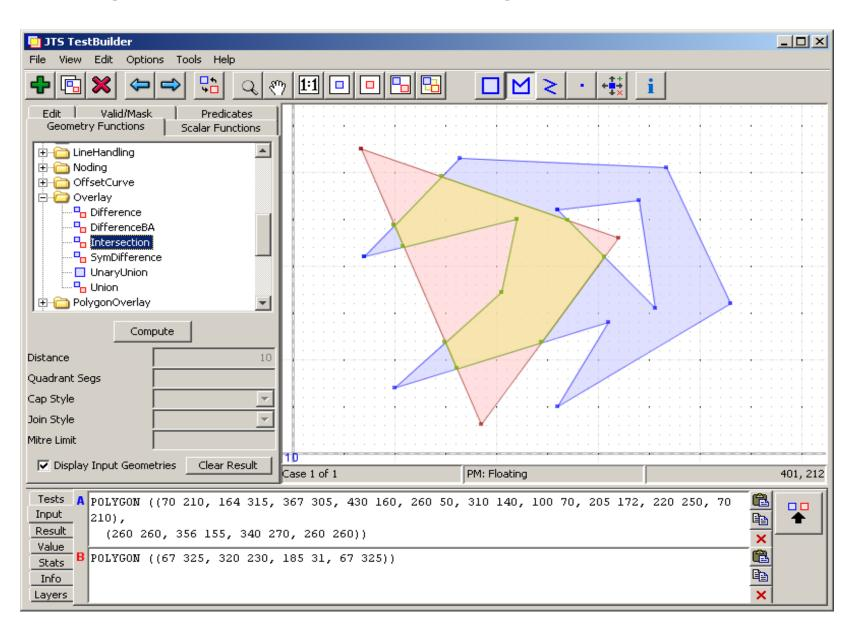
Line segment Noding

- find/create all intersections in set of Line Segments
- Snap-Rounding
- Planar Graph framework
- Precision Reduction



JTS TestBuilder

- Create/edit/view geometry
- Compute & view results of all JTS operations



JTS In Use

- JTS used for geometry processing in numerous open source and commercial geospatial applications
 - JUMP
 - BC Gov't Electronic Submission Framework
 - Internet Mapping Framework
 - GeoServer / GeoTools
 - Deegree
 - PostGIS (as GEOS)
 - Tlogica (Bulgaria)
- Other interesting applications
 - Font Creator (RobMeek.com)

Future Work

- Fully robust Overlay Operations
- Improve performance
 - o e.g. line noding, distance computation
- Optimize repeated method calls on single Geometry
 - o e.g. "find all geometries which intersect this geometry"
- Improve internal structure
- Geometry simplification / generalization methods
 - Douglas-Peucker line simplification, etc
- Generalized Distance methods
 - Hausdorff distance, Frechet distance, etc
- User-defined Geometry representation
 - Allows easier adaptation to other Geometry APIs, database structures
- Affine Transform
- Linear Referencing operations
- Improved/Extended Spatial Indexes
 - Undetable Quadtree D tree Visitor nettern